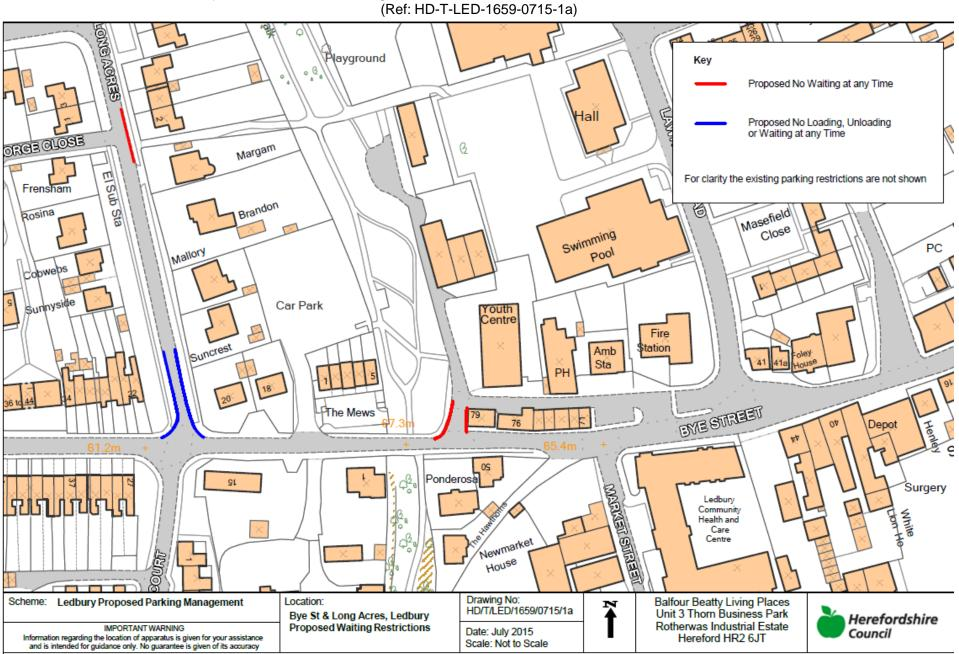
Ledbury Town Council



Economic Development & Planning Committee Meeting 7th January 2016 TRO PROPOSALS

Bye Street & Long Acres - Proposed Waiting Restrictions



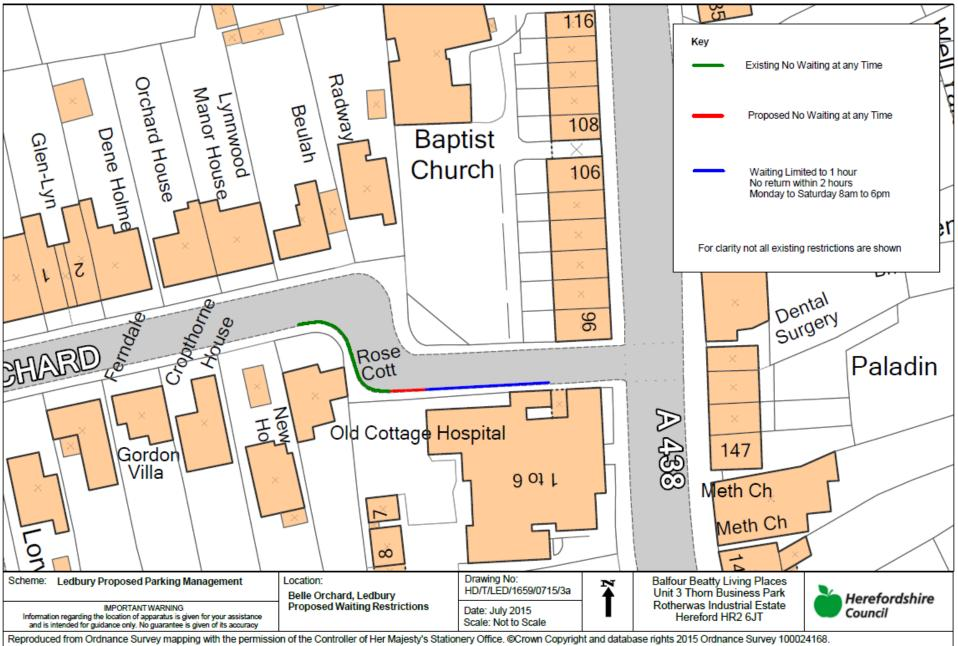
Reproduced from Ordnance Survey mapping with the permission of the Controller of Her Majesty's Stationery Office. ©Crown Copyright and database rights 2015 Ordnance Survey 100024168. Unauthorised reproduction infringes Crown copyright and may lead to prosecution or civil proceedings.

Orchard Lane & Long Acres – Proposed Waiting Restrictions (Ref: HD-T-LED-1659-0715-2a)

Swind Key Leadon Bank Bungalow Proposed No Waiting at any Time rchard Warrenmead Day House Centre Myrtle Villas Leadon Bank Տսե 14 40 23 71 QL BELLEOROHL A 400 147 ESOTO GENTROLO ETITER Strathmore Brunswick legina **ICB** Ledbury Primary School LEDBURY FORSLANE Sta Recreation Ground MARCARE ROAD Indo Location: Drawing No: Balfour Beatty Living Places Scheme: Ledbury Proposed Parking Management Ņ HD/T/LED/1659/0715/2a Unit 3 Thorn Business Park Orchard Ln & Long Acres, Ledbury Herefordshire Rotherwas Industrial Estate Proposed Waiting Restrictions IMPORTANT WARNING Date: July 2015 Council Hereford HR2 6JT Information regarding the location of apparatus is given for your assistance Scale: Not to Scale and is intended for guidance only. No guarantee is given of its accuracy

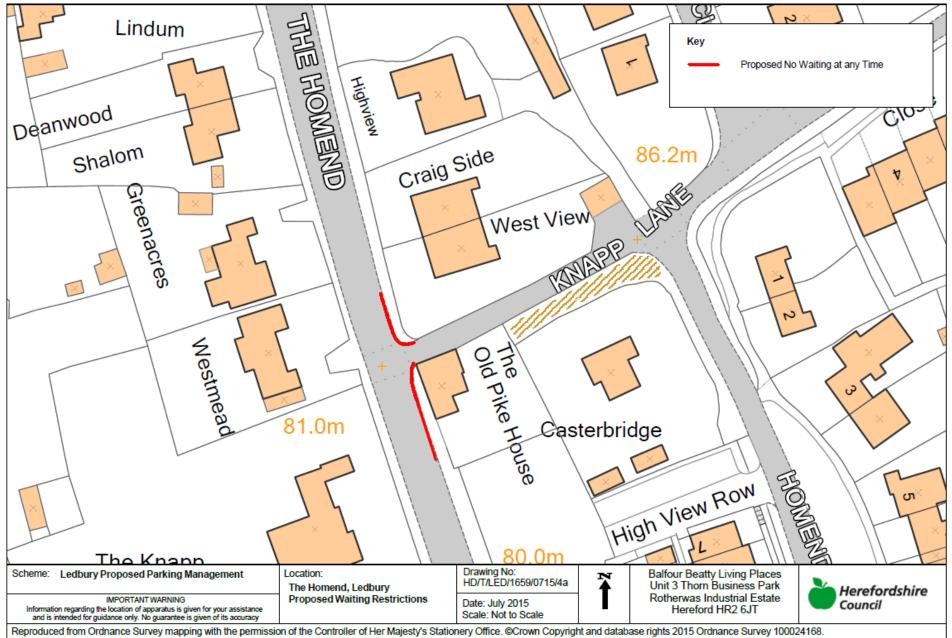
Reproduced from Ordnance Survey mapping with the permission of the Controller of Her Majesty's Stationery Office. ©Crown Copyright and database rights 2015 Ordnance Survey 100024168. Unauthorised reproduction infringes Crown copyright and may lead to prosecution or civil proceedings.

Belle Orchard – Proposed Waiting Restrictions (Ref: HD-T-LED-1659-0715-3a)



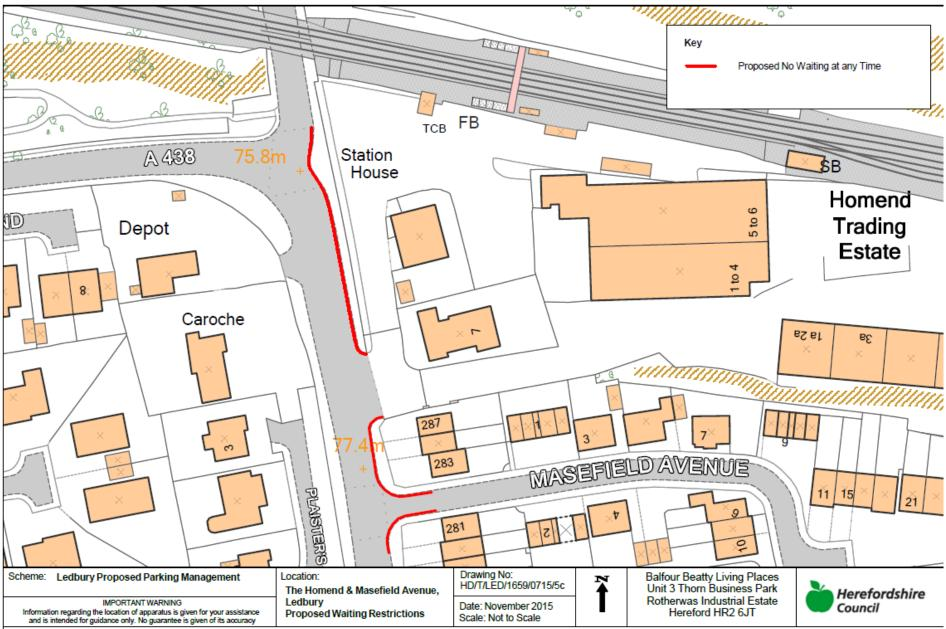
Unauthorised reproduction infringes Crown copyright and may lead to prosecution or civil proceedings.

The Homend – Proposed Waiting Restrictions (Ref: HD-T-LED-1659-0715-4a)



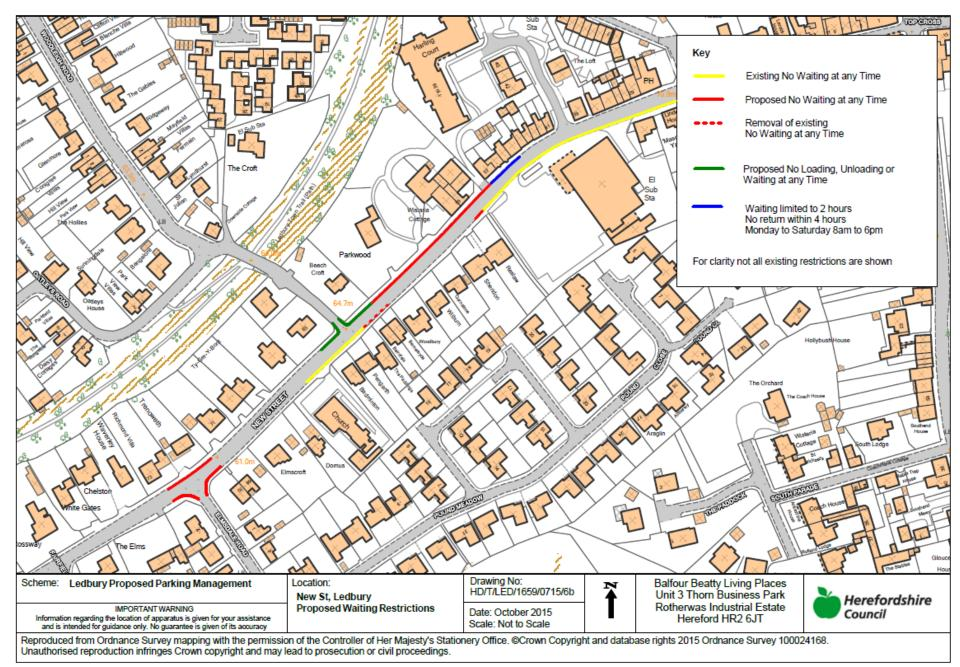
Unauthorised reproduction infringes Crown copyright and may lead to prosecution or civil proceedings.

The Homend & Masefield Avenue – Proposed Waiting Restrictions (Ref: HD-T-LED-1659-0715-5c)



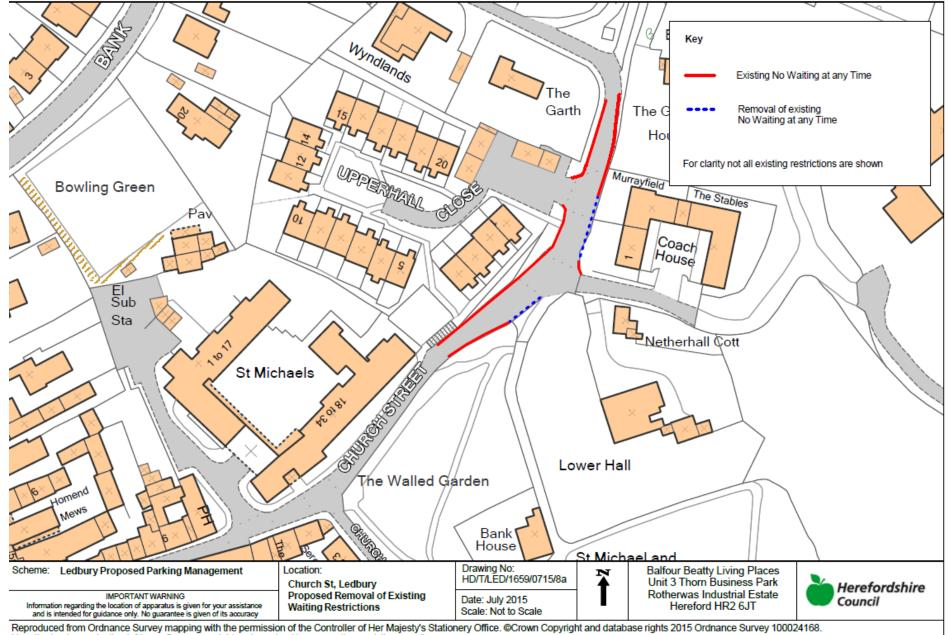
Reproduced from Ordnance Survey mapping with the permission of the Controller of Her Majesty's Stationery Office. ©Crown Copyright and database rights 2015 Ordnance Survey 100024168. Unauthorised reproduction infringes Crown copyright and may lead to prosecution or civil proceedings.

New Street – Proposed Waiting Restrictions (Ref: HD-T-LED-1659-0715-6b)



Church Street – Proposed Removal of Existing Waiting Restrictions

(Ref: HD-T-LED-1659-0715-8a)



Unauthorised reproduction infringes Crown copyright and may lead to prosecution or civil proceedings.